Tundra Ecosystems: a Regional Scale Case Study and the Impact of Climate Change





Professor Graeme Swindles
Head of Geography, Queen's University Belfast

Learning outcomes

After this session you should have an understanding of:

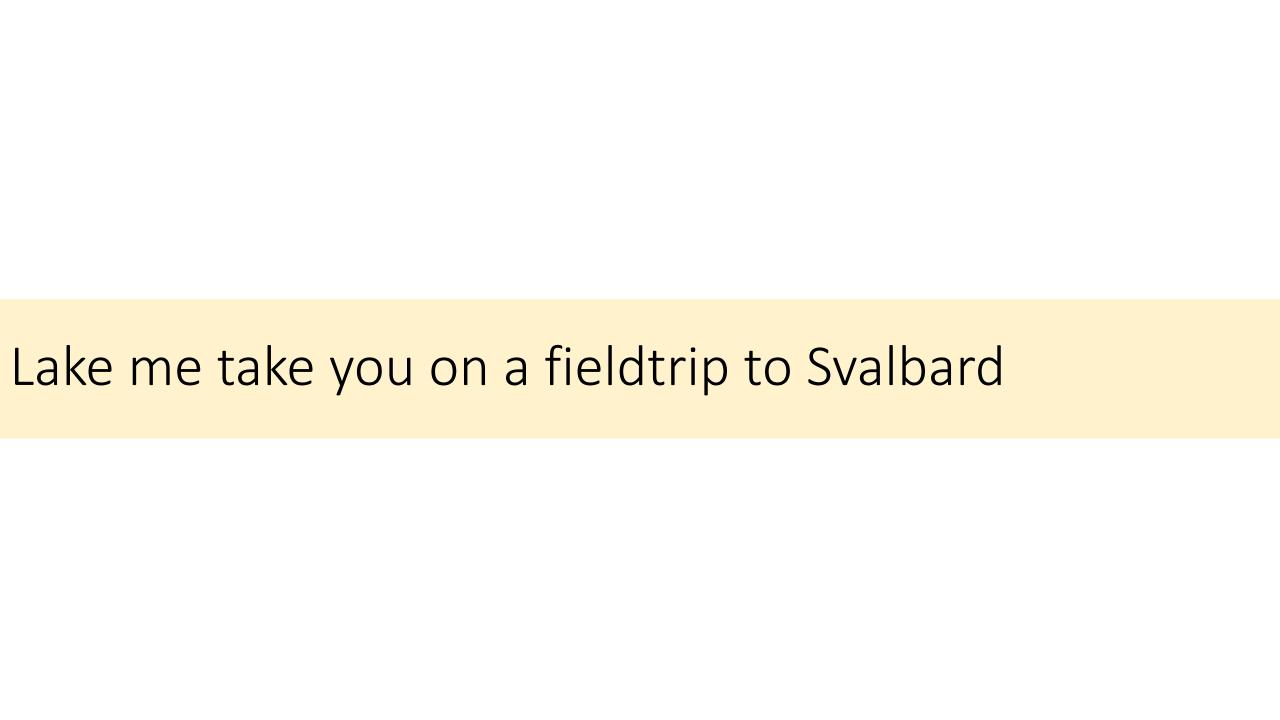
- Features of Tundra ecosystems
- Differences between Tundra and Boreal ecosystems
- Climate Change impacts on Tundra ecosystems
- Cutting-edge research
- Two case studies

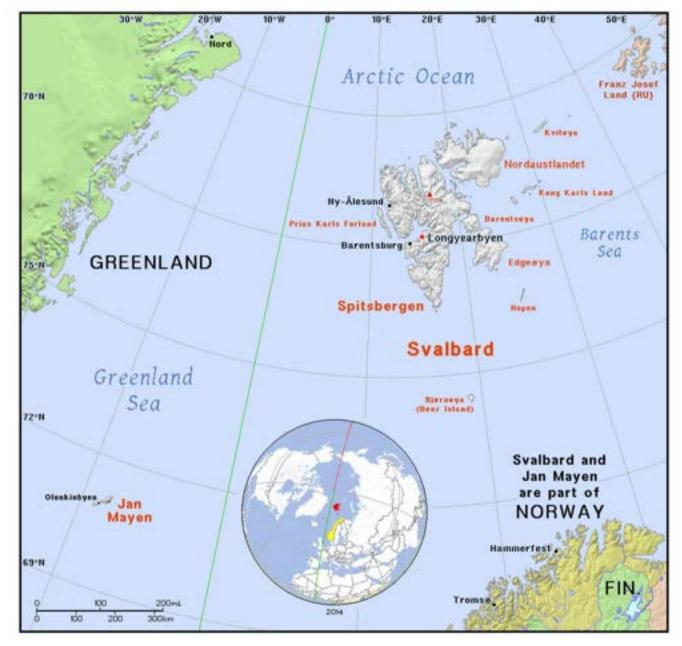


Tundra ecosystems

What do Tundra environments look like?







The fastest-warming place on Earth

Svalbard has jumped 4°C in the past 50 years.

SVALBARD AND JAN MAYEN











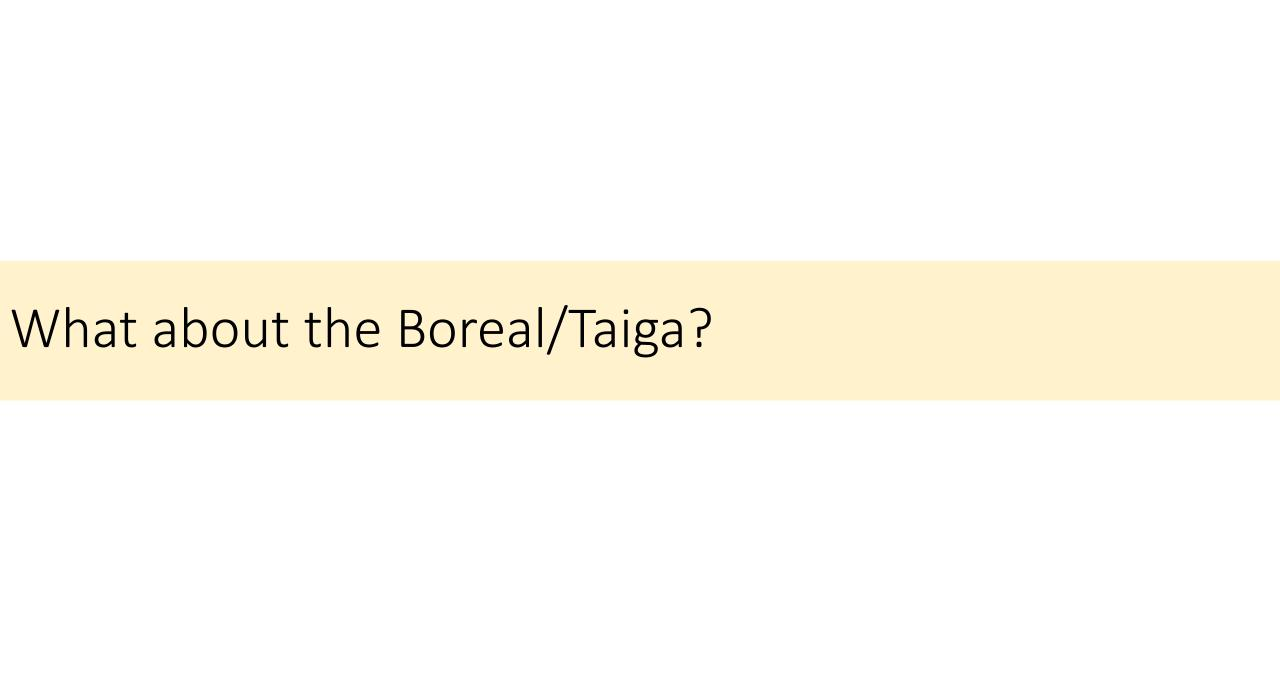








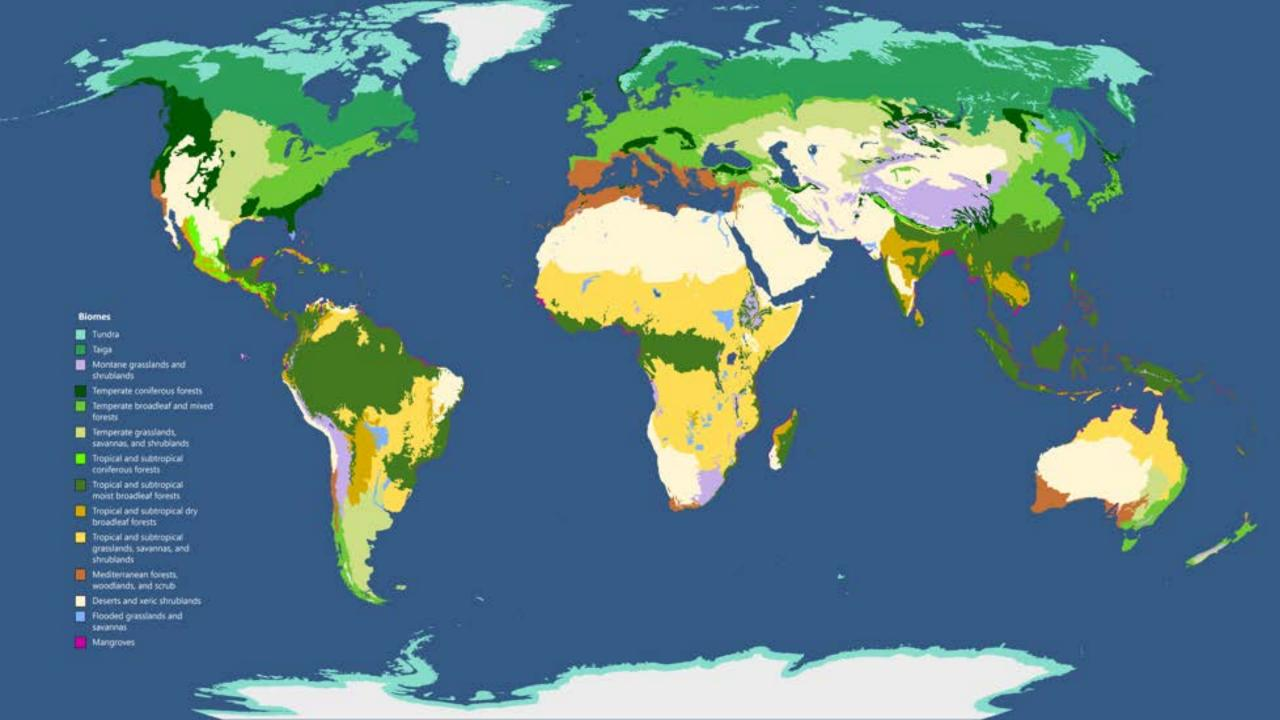


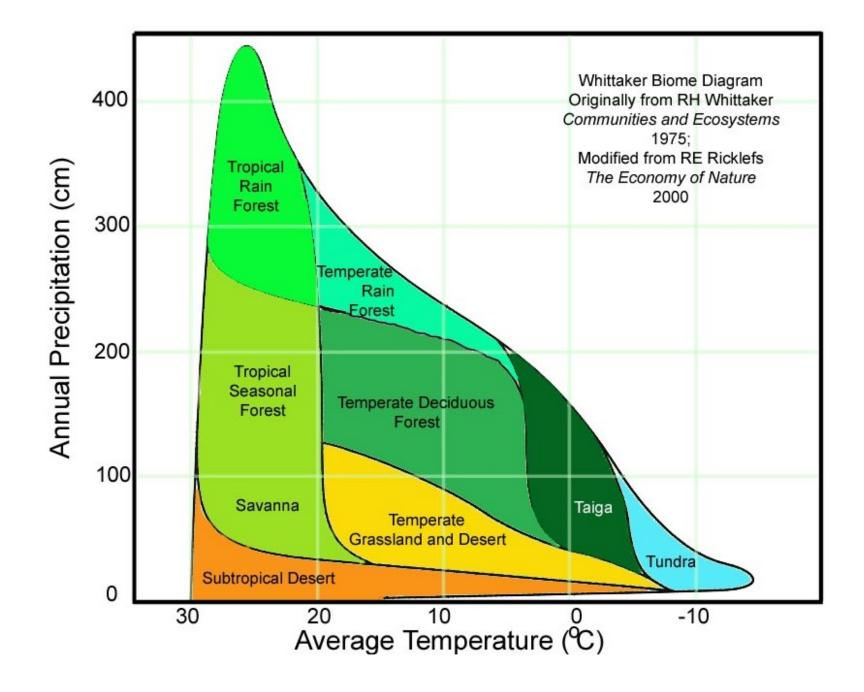




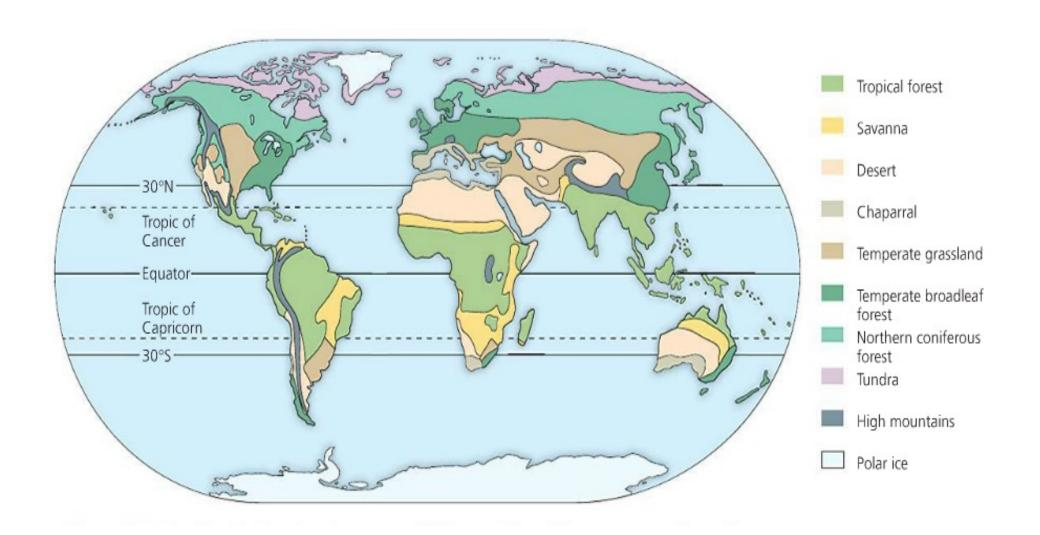
Definitions and concepts

- The biome where tree growth is hindered by frigid temperatures and short growing seasons.
- Russian тундра (tundra) from the Kildin Sámi word тўндар (tūndâr) meaning "uplands", "treeless mountain tract".
- Arctic tundra, Alpine tundra and Antarctic tundra
- Tundra vegetation is composed of dwarf shrubs, sedges, grasses, mosses, and lichens with some scattered trees. Scattered trees grow in some tundra regions.
- Ecotone or treeline
- Soils are often highly organic, rich in N and P
- Permafrost
- Carbon sink, store, Greenhouse gases
- Climate change impacts on stored carbon?



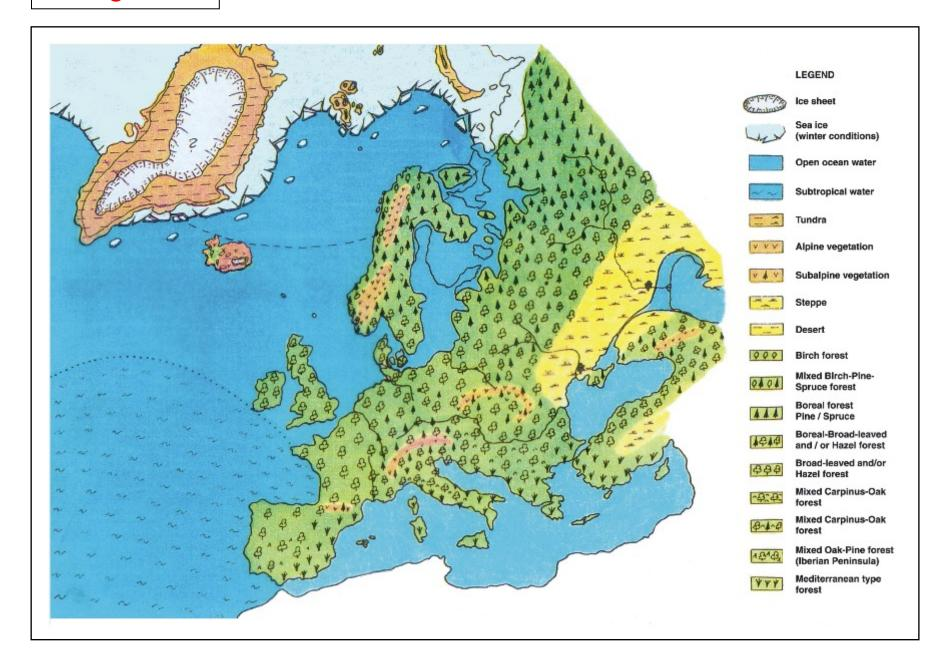



Climate exerts a major control on global patterns of diversity and productivity.



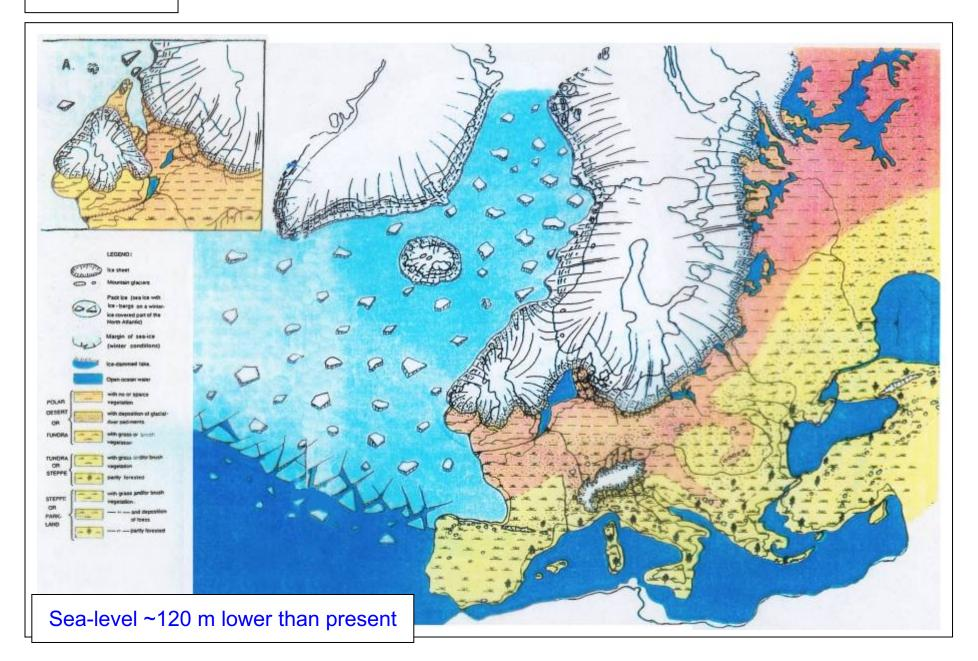
It hasn't always been like this!

Interglacials



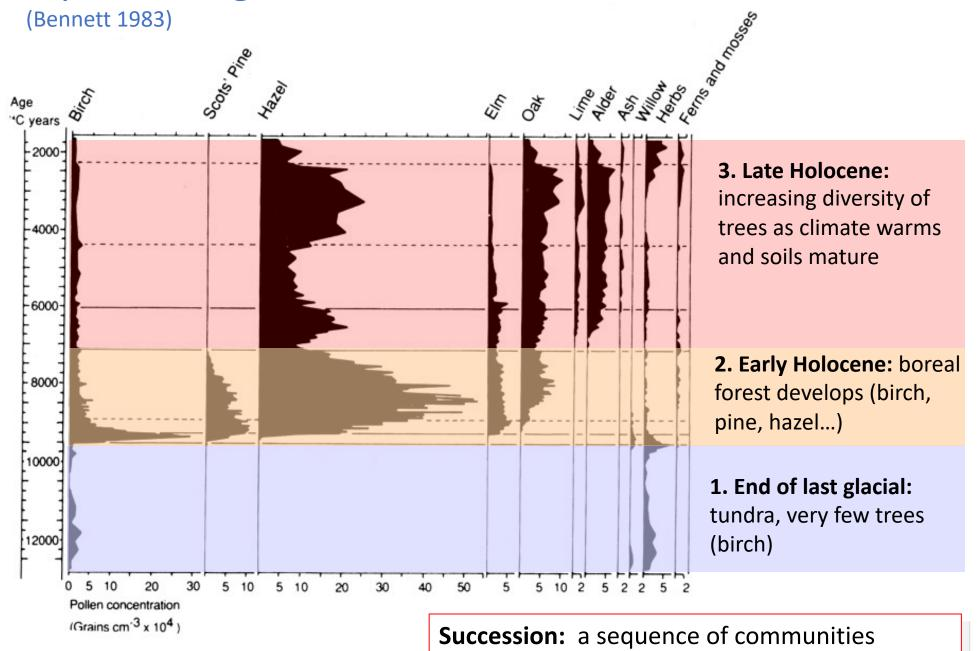


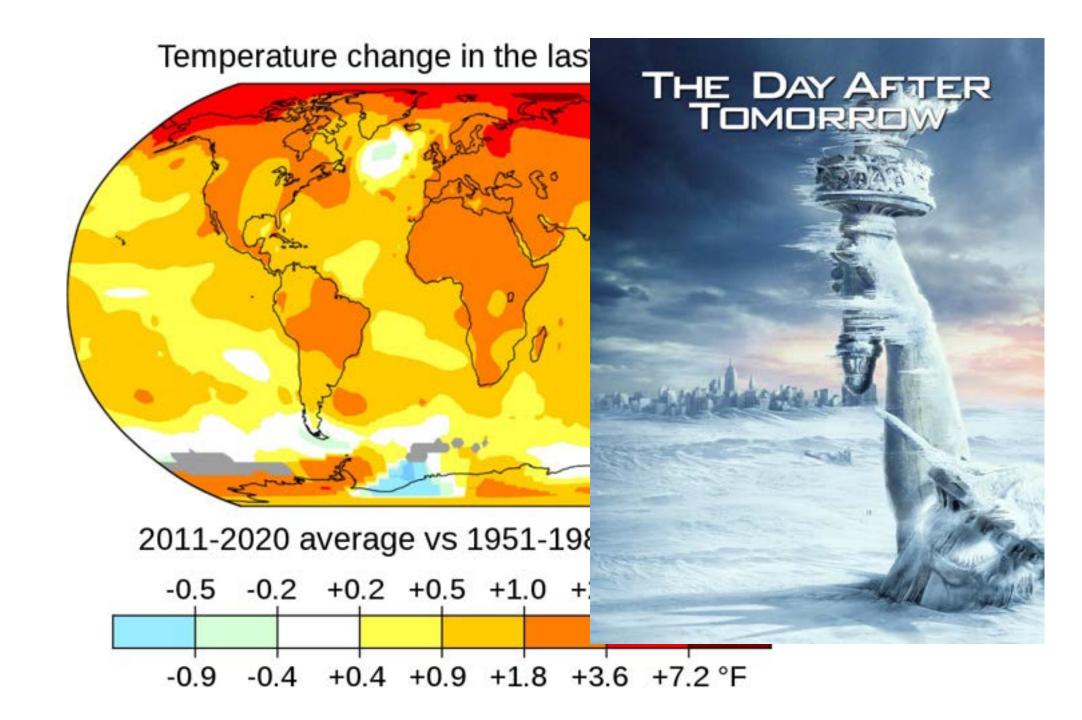
Glacials





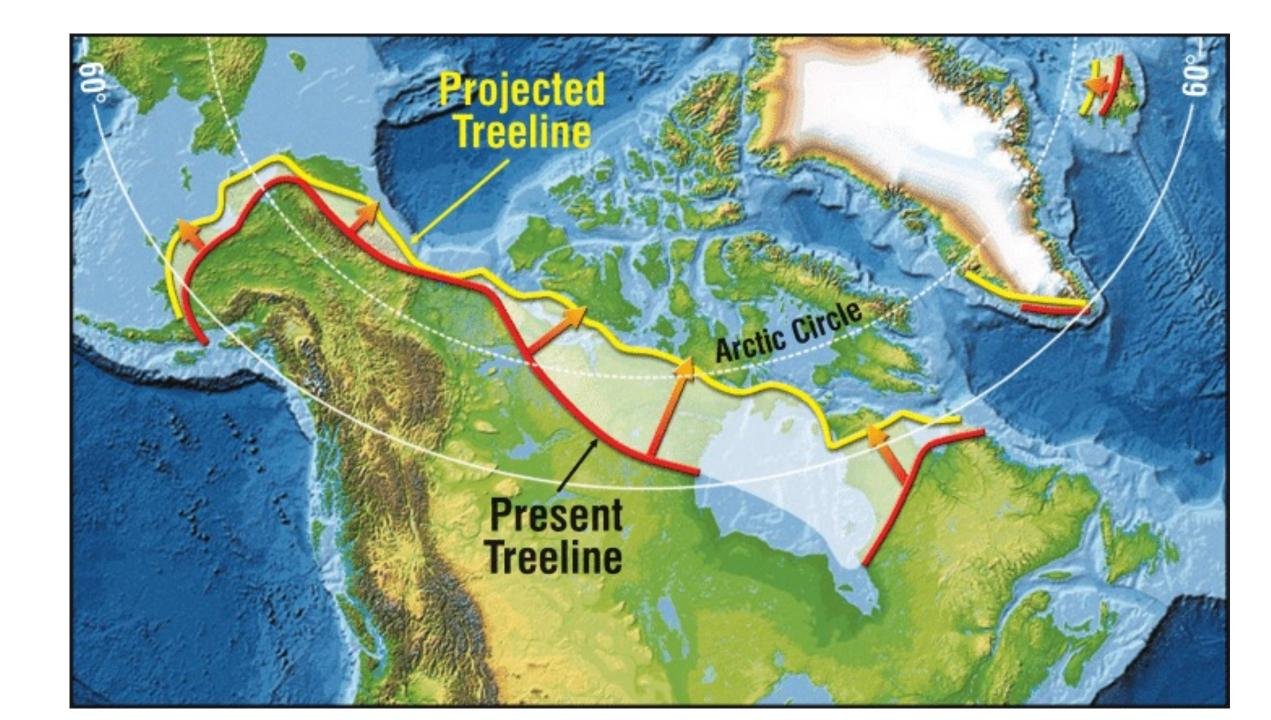
A pollen diagram: Hockham Mere, Norfolk, UK





What are the effects of climate change in Tundra ecosystems?

- Boreal forest is marching northwards (ecotone/treeline is moving)
- Ecosystems are changing
 - Northward migration
 - Longer growing season
- Carbon cycling is changing
- Lots more ponds and open water in summer
- New peatlands are "switching on" in the Tundra



Optimum conditions

- All organisms have an optimum set of environmental variables for their survival.
- Around this there is a range of conditions which they can survive.
- Different organisms have evolved for different conditions.

Optimum Environment

One organisms stress maybe another's optimum

Human optimum conditions, 25 degrees, on the beach

VS.

polar bear, -25 degrees, on an ice-flow

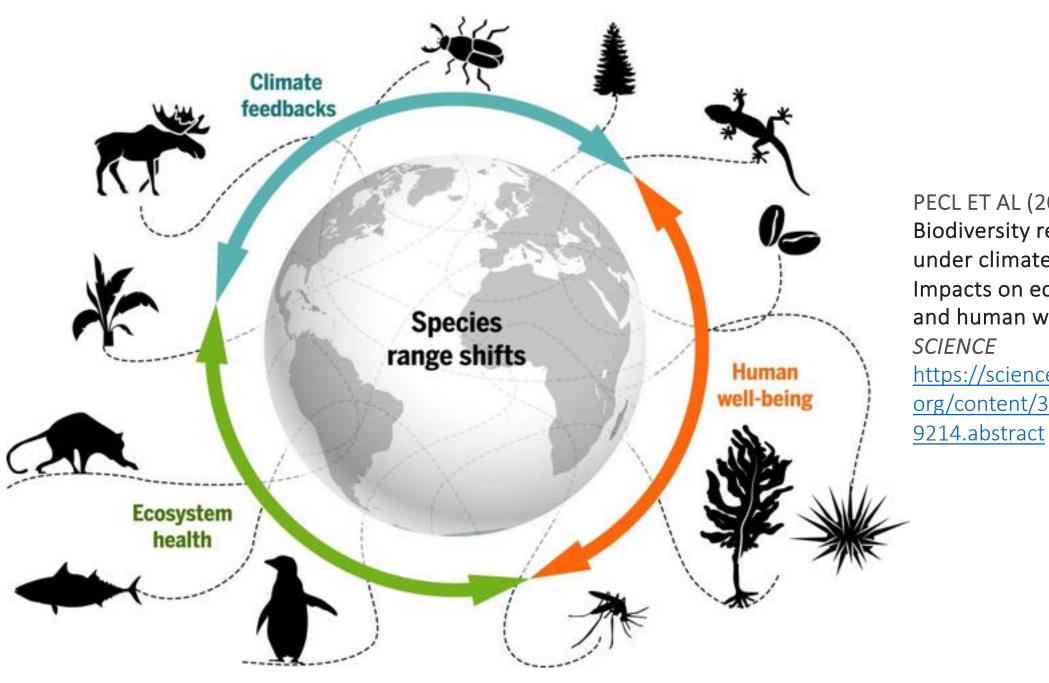




Distribution



• Many organisms move north or to a higher altitude.



PECL ET AL (2017).

Biodiversity redistribution under climate change: Impacts on ecosystems and human well-being

https://science.sciencemag. org/content/355/6332/eaai

Cutting-edge research



Contents lists available at ScienceDirect

Science of the Total Environment







Climate-induced hydrological fluctuations shape Arctic Alaskan peatland plant communities

Mariusz Galka *- , Andrei-Cosmin Diaconu *, Anna Cwanek *, Lars Hedenäs *, Klaus-Holger Knorr *, Piotr Kołaczek *, Edyta Łokas *, Milena Obremska *, Graeme T. Swindles *- , Angelica Feurdean *-)

- * University of Lods, Faculty of Biology and Environmental Protection, Department of Biographys, Polissocology and Nature Communication, Banacha 1/3, 96-237 Lods, Polisso
- 8 Bulles-Belyai University, Department of Geology, Claj Napoca, Romania
- * Department of Mass Spectrometry, The Honeyk Newsodnis points's treatment of Nuclear Physics, Polish Academy of Sciences, Euclideanshings 152, 21-342 Evaluine, Polisad.
- ⁶ Swedish Museum of Natural Honey, Department of Steams, Stockholm, Sweden
- * University of Minuter, Institute of Landscape Realogy, Eurlyshology & Biographeniumy Group, Heisenberger 2, 48149 Minuter, Germany
- Climate Change Ecology Research Unit, Adam Mickiewicz University, Premart, R. Krygowoltings 10, 63-680 Framart, Poland
- * Instines of Geological Sciences, Polish Academy of Sciences, Twards 51/55, 40-818 Warsese, Poland.
- ^b Geography, School of Natural and Bulk Environment, Queen's University Belfast, Relfast, UK
- ¹ Deares-Carloson Geoscionce Centry and Department of Earth Sciences, Carloton University, Omnies, Ontario, Canada
- Gootle Chiversity, Jounnal of Physical Geography, Frankfust are Main, Germany

HIGHLIGHTS

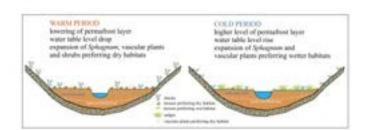
- palanoecological studies reveal environmental changes over the last 700 years
- plant communities in Artic Alaska follow hydrological shifts triggered by climate change
- dominance of urdges and momes growing in wetter liabitate during cooler periods
- exceptional low water table depth over the last three decades
- expansion of dry habitet Sphagman moss and woody taxa species over the last decades

ARTICLE INFO

Editor: Fang Wang

Reywords: Pracked Climate changes Strulu spending Palaeoltydrology Mours

GRAPHICAL ABSTRACT



ABSTRACT

Rapidly increasing temperatures in high-latitude regions are causing major changes in welland ecosystems. To assess the impact of concentinant hydroclimatic fluctuations, mineral deposition, and autogenous succession on the rate and direction of changing articipant communities in Artic Alaska, we conducted dotaled polae-oecological analyses using plant monerators; pollen, testate amorbos, elemental analyses, and radiocarbos and lead (2¹¹Ph) dating on two replicate monoliths from a position that developed in a river valley on the northern footbills of the Books Rangs. We observed an expansion of Sphagman populations and vascular plants preferring day habitats, such as Sphagman wormuniff, Sphagman over, aquorouse, Polyrichum articum, Aukoomnium politore and Soltr sp., in recent decades between 2000 and 2015 CE, triggered by an increase in temperature and

WARM PERIOD lowering of permafrost layer water table level drop expansion of Sphagnum, vascular plants and shrubs preferring dry habitats shrubs mosses preferring dry habitat mosses preferring wet habitat vascular plants preferring dry habitat mosses preferring wet habitat vascular plants preferring dry habitat mosses preferring dry habitat vascular plants preferring dry habitat





Water Resources Research



RESEARCH ARTICLE

10:1029/2023WR035398

Key Points:

- Depth and humification are important controls for horizontal saturated hydrautic conductivity in a degrading Swedish palsa complex
- Peat hydraulic properties did not significantly differ between desiccating and collapsed areas of the pulsa complex.
- An existing model, trained on lower-latitude peatlands, predicted horizontal saturated hydraulic conductivity adequately, with low bias

Correspondence to:

R. E. Fewster, richardefewster ac@gmail.com

Citation:

Fewster, R. E., Morris, P. J., Swindles, G. T., Baird, A. J., Turner, T. E., & Ivanovic, R. F. (2023). Controls on saturated hydraudic conductivity in a degrading permafrost peatland complex. Water Resources Research, 59, e2023WR035398, https://doi. org/10.1029/2023WR035398

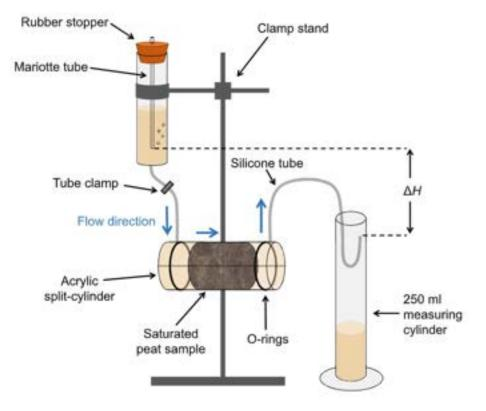
Received 22 MAY 2023 Accepted 22 SEP 2023

Controls on Saturated Hydraulic Conductivity in a Degrading Permafrost Peatland Complex

Richard E. Fewster^{1,2} , Paul J. Morris¹ , Graeme T. Swindles^{3,4}, Andy J. Baird¹ , T. Edward Turner⁵, and Ruza F. Ivanovic⁶

'School of Geography, University of Leeds, Leeds, UK, 'Department of Geography, University of Exeter, Exeter, UK, 'Geography, School of Natural and Built Environment, Queen's University Belfast, Belfast, UK, 'Ottawa-Carleton Geoscience Centre and Department of Earth Sciences, Carleton University, Ottawa, ON, Canada, 'Forestry and Land Scotland, Dumfries, UK, 'School of Earth and Environment, University of Leeds, Leeds, UK

Abstract Permafrost peatlands are vulnerable to rapid structural changes under climatic warming, including vertical collapse. Peatland water budgets, and therefore peat hydraulic properties, are important determinants of vegetation and carbon fluxes. Measurements of hydraulic properties exist for only a limited number of permafrost peatland locations, primarily concentrated in North America. The impacts of thaw-induced collapse upon properties such as horizontal saturated hydraulic conductivity (K_h) , and thus lateral drainage, remain poorly understood. We made laboratory determinations of K_k from 82 peat samples from a degrading Swedish palsa mire. We fitted a linear mixed-effects model (LMM) to establish the controls on K_{ω} which declined strongly with increasing depth, humification and dry bulk density. Depth exerted the strongest control on K_k in our LMM, which demonstrated strong predictive performance ($r^2 = 0.605$). Humification and dry bulk density were influential predictors, but the high collinearity of these two variables meant only one could be included reliably in our LMM. Surprisingly, peat K, did not differ significantly between desiccating and collapsed palsas. We compared our site-specific LMM to an existing, multi-site model, fitted primarily to boreal and temperate peatlands. The multi-site model made less skillful predictions ($r^2 = 0.528$) than our site-specific model, possibly due to latitudinal differences in peat compaction, floristic composition and climate. Nonetheless, low bias means the multi-site model may still be useful for estimating peat K_a at high latitudes. Permafrost peatlands remain underrepresented in multi-site models of peat hydraulic properties, and measurements such as ours could be used to improve future iterations.





Contents lists available at ScienceDirect

Quaternary Science Reviews





Holocene vegetation dynamics of circum-Arctic permafrost peatlands



Richard E. Fewster ^{a, *}, Paul J. Morris ^a, Graeme T. Swindles ^{b, c}, Ruza F. Ivanovic ^d, Claire C. Treat ^e, Miriam C. Jones ^f

- a School of Geography, University of Leeds, Leeds, LS2 9fT, United Kingdom
- ^b Geography, School of Natural and Built Environment, Queen's University Belfast, Belfast, BT7 1NN, United Kingdom
- Contawa-Carleton Geoscience Centre and Department of Earth Sciences, Carleton University, Ottawa, Ontario, Canada
- d School of Earth and Environment, University of Leeds, Leeds, LS2 9JT, United Kingdom
- e Alfred Wegener Institute Helmholtz Center for Polar and Marine Research, Potsdam, Germany

ARTICLE INFO

Article history: Received 5 December 2022 Received in revised form 24 February 2023 Accepted 18 March 2023 Available online 31 March 2023

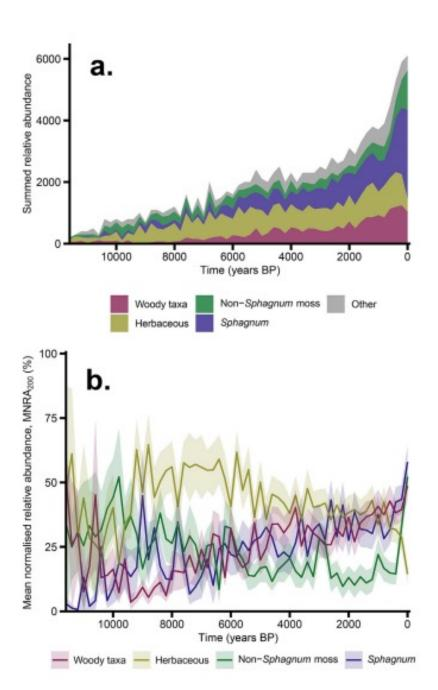
Handling Editor: Yan Zhao

Keywords:
Permafrost
Peatlands
Plant macrofossils
Shrubification
Vegetation dynamics
Palaeoecology
Holocene
Paleogeography

ABSTRACT

Vegetation shifts in circum-Arctic permafrost peatlands drive feedbacks with important consequences for peatland carbon budgets and the extent of permafrost thaw under changing climate. Recent shrub expansion across Arctic tundra environments has led to an increase in above-ground biomass, but the long-term spatiotemporal dynamics of shrub and tree growth in circum-Arctic peatlands remain unquantified. We investigate changes in peatland vegetation composition during the Holocene using previously-published plant macrofossil records from 76 sites across the circum-Arctic permafrost zone. In particular, we assess evidence for peatland shrubification at the continental scale. We identify increasing abundance of woody vegetation in circum-Arctic peatlands from -8000 years BP to present, coinciding with declining herbaceous vegetation and widespread Sphagnum expansion. Ecosystem shifts varied between regions and present-day permafrost zones, with late-Holocene shrubification most pronounced where permafrost coverage is presently discontinuous and sporadic. After -600 years BP, we find a proliferation of non-Sphagnum mosses in Fennoscandia and across the present-day continuous permafrost zone; and rapid expansion of Sphagnum in regions of discontinuous and isolated permafrost as expected following widespread fen-bog succession, which coincided with declining woody vegetation in eastern and western Canada. Since -200 years BP, both shrub expansion and decline were identified at different sites across the pan-Arctic, highlighting the complex ecological responses of circum-Arctic peatlands to post-industrial climate warming and permafrost degradation. Our results suggest that shrubification of circum-Arctic peatlands has primarily occurred alongside surface drying, resulting from Holocene climate shifts, autogenic peat accumulation, and permafrost aggradation. Future shrubification of circum-Arctic peatlands under 21st century climate change will likely be spatially heterogeneous, and be most prevalent where dry microforms persist.

© 2023 The Authors, Published by Elsevier Ltd. This is an open access article under the CC BY license (http://creativecommons.org/licenses/by/4.0/).



Florence Bascom Geoscience Center, U.S. Geological Survey, Reston, USA



Article https://doi.org/10.1038/s41467-022-32711-4

Recent climate change has driven divergent hydrological shifts in high-latitude peatlands

Received: 8 February 2022

Accepted: 10 August 2022

Published online: 24 August 2022

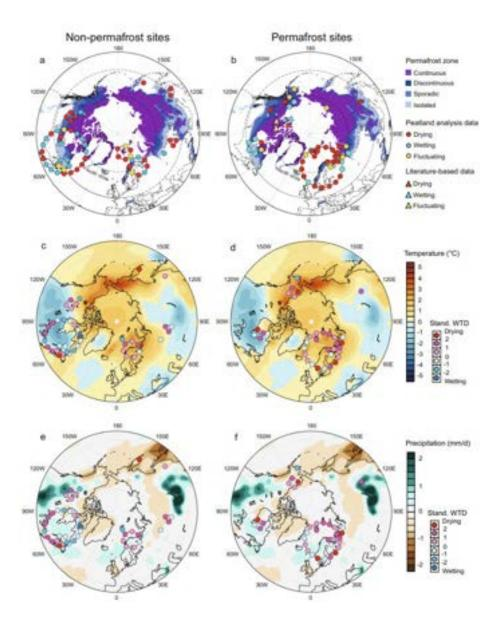
Check for updates

Hui Zhang ® ^{1,2} ⋈, Minna Väliranta ® ^{2,3} ⋈, Graeme T. Swindles ® ^{4,5}, Marco A. Aquino-López ® ⁶, Donal Mullan ⁴, Ning Tan ¹, Matthew Amesbury ® ^{2,7}, Kirill V. Babeshko ^{8,9}, Kunshan Bao ® ¹⁰, Anatoly Bobrov ⁸, Viktor Chernyshov ¹¹, Marissa A. Davies ® ¹², Andrei-Cosmin Diaconu ¹³, Angelica Feurdean ® ^{14,15}, Sarah A. Finkelstein ® ¹², Michelle Garneau ® ¹⁶, Zhengtang Guo ¹, Miriam C. Jones ® ¹⁷, Martin Kay ¹⁸, Eric S. Klein ® ¹⁹, Mariusz Lamentowicz ® ²⁰, Gabriel Magnan ¹⁶, Katarzyna Marcisz ® ²⁰, Natalia Mazei ⁸, Yuri Mazei ^{8,9,21}, Richard Payne ^{22,32}, Nicolas Pelletier ²³, Sanna R. Piilo ® ^{2,3}, Steve Pratte ® ²⁴, Thomas Roland ® ⁷, Damir Saldaev ^{8,9}, William Shotyk ²⁵, Thomas G. Sim ® ^{7,26}, Thomas J. Sloan ²⁶, Michał Słowiński ® ²⁷, Julie Talbot ® ²³, Liam Taylor ® ²⁶, Andrey N. Tsyganov ® ^{8,21}, Sebastian Wetterich ® ^{28,29}, Wei Xing ³⁰ & Yan Zhao ³¹

High-latitude peatlands are changing rapidly in response to climate change, including permafrost thaw. Here, we reconstruct hydrological conditions since the seventeenth century using testate amoeba data from 103 high-latitude peat archives. We show that 54% of the peatlands have been drying and 32% have been wetting over this period, illustrating the complex ecohydrological dynamics of high latitude peatlands and their highly uncertain responses to a warming climate.

The majority of peatlands are located in high latitudes¹ and store ca. one third of the global soil carbon (C)². The balance between photosynthesis-driven carbon dioxide (CO₂) sequestration and

decomposition-driven CO₂ and methane (CH₄) emissions determines the peatland net C budget and subsequently the overall climate feedback. Peatland water-table position is a decisive factor in this balance.



nature climate change

ARTICLES

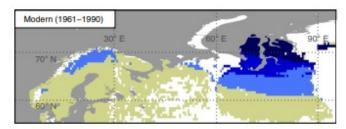
https://doi.org/10.1038/s41558-022-01296-7

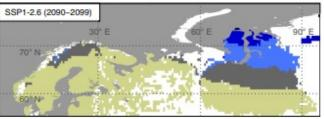


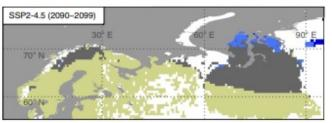
Imminent loss of climate space for permafrost peatlands in Europe and Western Siberia

Richard E. Fewster^{®1™}, Paul J. Morris^{®1}, Ruza F. Ivanovic^{®2}, Graeme T. Swindles^{®3,4}, Anna M. Peregon^{®5,6} and Christopher J. Smith^{®2,7}

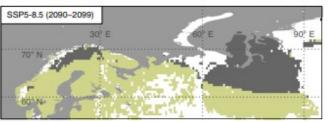
Human-induced climate warming by 2100 is expected to thaw large expanses of northern permafrost peatlands. However, the spatio-temporal dynamics of permafrost peatland thaw remain uncertain due to complex permafrost-climate interactions, the insulating properties of peat soils and variation in model projections of future climate. Here we show that permafrost peatlands in Europe and Western Siberia will soon surpass a climatic tipping point under scenarios of moderate-to-high warming (Shared Socioeconomic Pathway (SSP) 2-4.5, SSP3-7.0 and SSP5-8.5). The total peatland area affected under these scenarios contains 37.0-39.5 Gt carbon (equivalent to twice the amount of carbon stored in European forests). Our bioclimatic models indicate that all of Fennoscandia will become climatically unsuitable for peatland permafrost by 2040. Strong action to reduce emissions (SSP1-2.6) by the 2090s could retain suitable climates for permafrost peatlands storing 13.9 Gt carbon in northernmost Western Siberia, indicating that socio-economic policies will determine the rate and extent of permafrost peatland thaw.

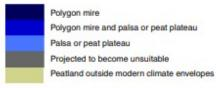












IOP Publishing

Devision, Res. Lett. 16 (2021) 054001

https://doi.org/10.1088/1748-9326/aba00b

ENVIRONMENTAL RESEARCH

LETTERS



OPEN ACCESS

ACCEPATE

22 July 2020

22 Summery 2021

ACCOPTED THE PUBLICATION

26 Sensory 2021

PUBLISHED

11 February 2021

Original content from this work may be used under the terms of the Courtes Contents Assertation 4.0 license.

Any further distribution of this work must maintain sitribution to the author(s) and the title of the work, journal citation and DOL



LETTER

Divergent responses of permafrost peatlands to recent climate change

Thomas G Sim' , Graeme T Swindles , Paul J Morris', Andy J Baird', Claire L Cooper',
Angela V Gallego-Sala' , Dan J Charman' , Thomas P Roland', Werner Borken', Donal J Mullan',
Marco A Aquino-López' and Mariusz Galka'

- School of Geography, University of Leeds, Leeds, United Kingdom
- Geography, School of Natural and Built Environment, Queen's University Belfast, Belfast, United Kingdom
- Ottawa-Carleton Geoscience Centre and Department of Earth Sciences, Carleton University, Ottawa, Ontario, Canada
- School of Geography, University of Lincoln, Lincoln, United Kingdom
- Geography, College of Life and Environmental Sciences, University of Exeter, Exeter, United Kingdom
- Soil Ecology, University of Bayreuth, Bayreuth Center of Ecology and Environmental Research (BayCEER), Dr.-Hans-Frisch-Str. 1-3, 95448, Bayreuth, Germany
- Centro de Investigacion en Matemáticas, Guanajuato, Mexico
- Faculty of Biology and Environmental Protection, Department of Biogeography, Paleoecology and Nature Protection, University of Lodz, 12/16 Banacha Str., Lodz, Poland

E-mail: gy12tgs@leedc.sc.uk

Keywords: permalrost, pearlands, climate change, hydrology, carbon

Supplementary material for this article is available online

Abstract

Permafrost peatlands are found in high-latitude regions and store globally-important amounts of soil organic carbon. These regions are warming at over twice the global average rate, causing permafrost thaw, and exposing previously inert carbon to decomposition and emission to the atmosphere as greenhouse gases. However, it is unclear how peatland hydrological behaviour, vegetation structure and carbon balance, and the linkages between them, will respond to permafrost thaw in a warming climate. Here we show that permafrost peatlands follow divergent ecohydrological trajectories in response to recent climate change within the same rapidly warming region (northern Sweden). Whether a site becomes wetter or drier depends on local factors and the autogenic response of individual peatlands. We find that bryophyte-dominated vegetation demonstrates resistance, and in some cases resilience, to climatic and hydrological shifts. Drying at four sites is clearly associated with reduced carbon sequestration, while no clear relationship at wetting sites is observed. We highlight the complex dynamics of permafrost peatlands and warn against an overly-simple approach when considering their ecohydrological trajectories and role as C sinks under a warming climate.

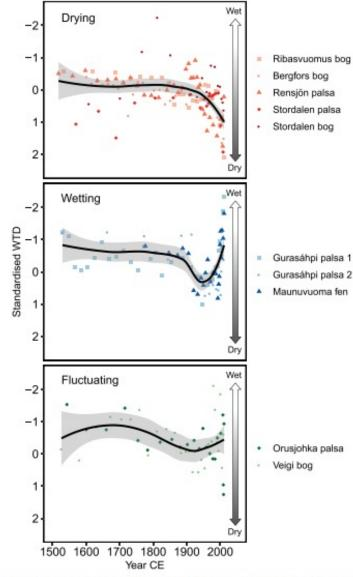


Figure 3. Water-table depth (WTD) data from all peat profiles since 1500 CE. WTD data are standardised for all peat profiles from 1500 CE. Results are divided into peat profiles exhibiting recent drying, wetting (preceded by drying) and asynchronously fluctuating WTD trends. For each panel a locally estimated scatterplot smoothing (loess) model is shown in black, with grey shading indicating the 95% confidence range of the loess function.

Qualentiary Science Reviews 207 (2010) 154-164.



Contents lists available at ScienceDirect

Quaternary Science Reviews

journal homepage: www.elsevier.com/locate/guaseirev



Evidence for ecosystem state shifts in Alaskan continuous permafrost peatlands in response to recent warming



Liam S. Taylor ^{a, *}, Graeme T. Swindles ^{a, b}, Paul J. Morris ^a, Mariusz Galka ^c, Sophie M. Green ^d

- * School of Grography. Distortally of Leeds, Lends, UK
- Ottowe Carleton Geoscience Centre and Department of Earth Sciences, Carleton University, Ottowa, Ontario, Canada
- Department of Geobotums and Plant Ecology, Faculty of Biology and Environmental Protection, University of Ladz, India, Poland
- * Geography, College of Life and Environmental Sciences, University of Eveter, Earter, UK

ARTICLE INFO

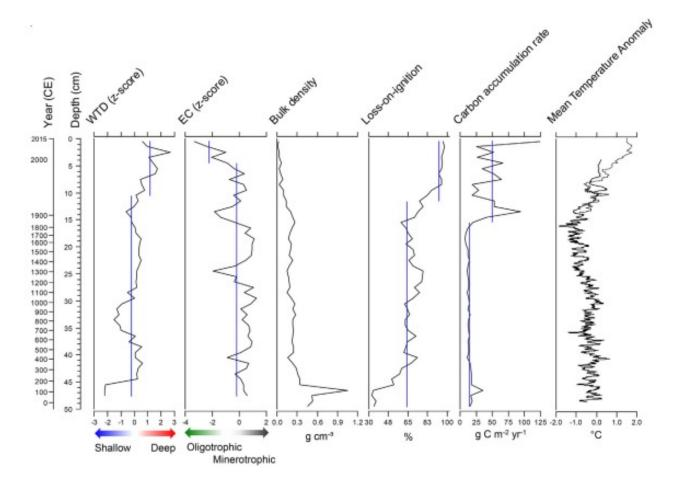
Article history: Received 18 September 2018 Received in revised form 10 January 2019 Accepted 3 February 2019 Acalable indice 14 February 2019

Rywords: Accts: Climate change Bulocone Hydrology Tentate amorban Bronstruction

ABSTRACT

Peatlands in continuous permafrost regions represent a globally-important store of organic carbon, the stability of which is thought to be at risk under future climatic warming. To better understand how these ecosystems may change in a warmer future, we use a palaeoenvironmental approach to reconstruct changes in two peatlands sear Toolik Lake on Alaska's North Slope (TPS1 and TPS2). We present the first testate amoeba-based reconstructions from peatlands in continuous permafrost, which we use to infer changes in water-table depth and porewater electrical conductivity during the past two millenia. TPS1 likely initiated during a warm period between 0 and 300 CE. Throughout the late-blolocene, both peatlands were minerotrophic fens with low carbon accumulation rates [means of BLA and 14.2 gC m⁻² yr⁻¹ for cores TPS1 and TPS2 respectively]. However, since the end of the Little loe Age, both fens have undergone a rapid transition tomarch oligotrophic peatlands, with deeper valer tables and increased carbon accumulation rates (means of 59.5 and 48.2 gC m⁻² yr⁻¹ for TPS1 and TPS2 respectively). We identify that recent warming has led to these two Alaskan rich fens to transition into poor fens, with greatly enhanced carbon accumulation rates. Our work demonstrates that some Arctic peatlands may become more productive with future regional warming, subsequently increasing their ability to sequenter carbon.

© 2019 Elsevier Ltd. All rights reserved.



Citibal and Planetary Charge 145 (2016) 42-56



Contents lists available at ScienceCirect

Global and Planetary Change





Holocene fire regimes and treeline migration rates in sub-arctic Canada



Kyle C. Sulphur ^{a,b,*}, Shantal A. Goldsmith ^a, Jennifer M. Galloway ^b, Andrew Macumber ^c, Fritz Griffith ^d, Graeme T. Swindles ^e, R. Timothy Patterson ^e, Hendrik Falck ^f, Ian D. Clark ^d

- * Department of Goocience, University of Colgory, Calgory, Alberta, Canada
- Netural Resources Conside, Conlegited Survey of Conside, Colgory, Alberta, Conside
- * Distance Corlector Geosciency Circle: Confeton Deliverally, Ottown, Chalons, Consolis
- ⁴ Department of Earth and Environmental Sciences, University of Ottawa, Ottawa, Ontaria, Casualis
- School of Geography, University of Levils, United Kingdom
- ⁷ Northwest Territories Geological Survey, Yellowlogic, Northwest, Territories, Cossida

ARTICLE INFO

Article featury: Becoived it revised form 9 August 2016 Auropad 9 August 2016 Auropad 9 August 2016 Available retire 10 August 2016

Arywords: Holome Polymology Polimecology Trooline Northwest Territories

ABSTRACT

Holocene climate change resulted in major vegetation reorganization in sub-arctic Canada near modern treeline. However, little is known of the effects of long-term climate change on boreal forest composition and fire regimes. below treeline in this region. We present a high-resolution vegetation and fire history from two sites within the modern borral forest in the central Northwest Territories, Canada, to provide new weight on sub-arctic vegetation response to Holocene climate dynamics and the role of fire in boreal ecosystems. Polynological analysis of sediments retrieved from Wate and Danny's lakes (informal) is used to reconstruct regional vegetation dynamics and bornal fire regimes. The longer Danny's Lake record documents treeline expansion beginning at ca. 7430-7220 cal yr 8P. Integration of our new data with previous work shows that breeline expanded between ca. 4050 cal. yr BP and ca. 1840 cal yr BP at a rate of ca. 50 m/yr in response to the 1-2 °C increase in temperature estimated for the Holocene Thermal Maximum. Forest fires were relatively frequent during the early Holocene. before declining in frequency in response to development of cooler and wetter climate conditions associated with the Neoelacial Thesinning after ca. 2200-2320 cal yr BF). We document a trend of increasing five frequency in the 20th century that is correlated with warming at this time. These dynamics south of modern treeline provide insight into factors creating beterogeneity in plant community responses to large-scale climate events in high northern latitudes and suggest that large scale reorganization of boreal vegetation and fice regimes can be expected over the coming decades.

Crown Copyright © 2016 Published by Elsevier B.Y. All rights reserved.


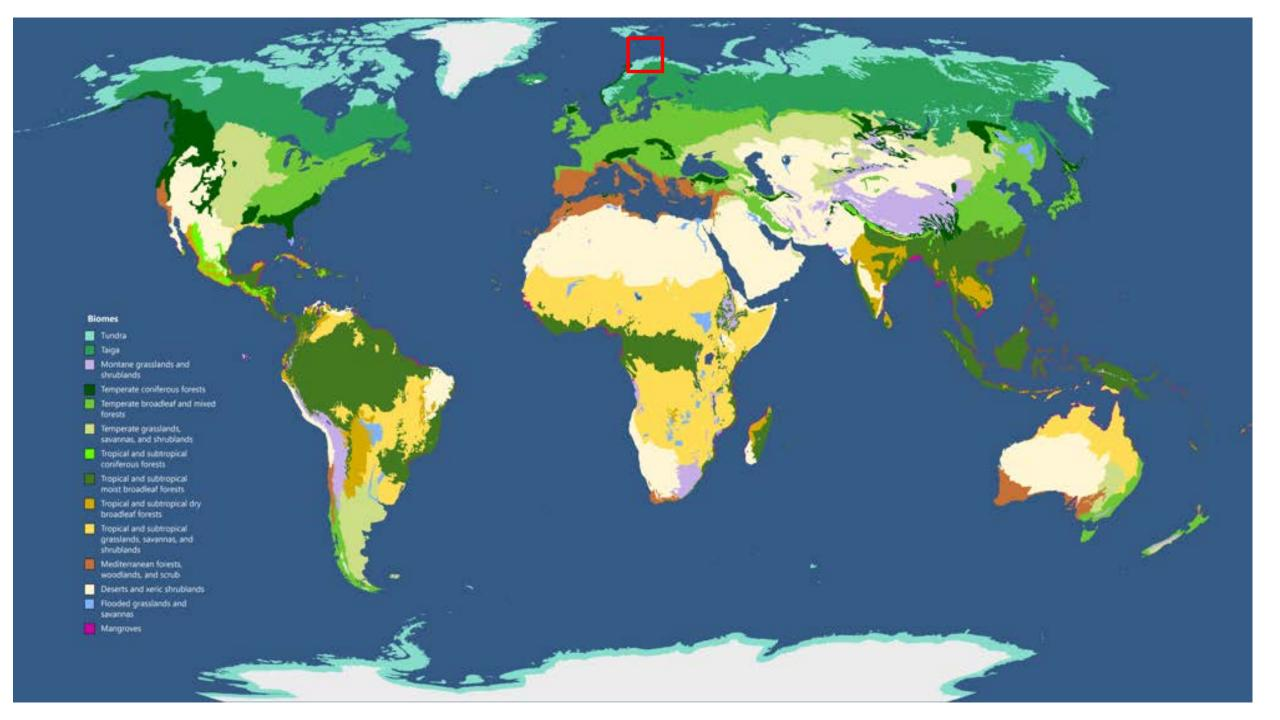


Fig. 6. Summary diagram showing interpreted regional climate and negotation recognitization events alongside sprace police, microscopic charcoal, marse and very fine silt fraction, 6°C and CN ratios of Dumy's and Walfe Likes.

Case Study 1: Abisko















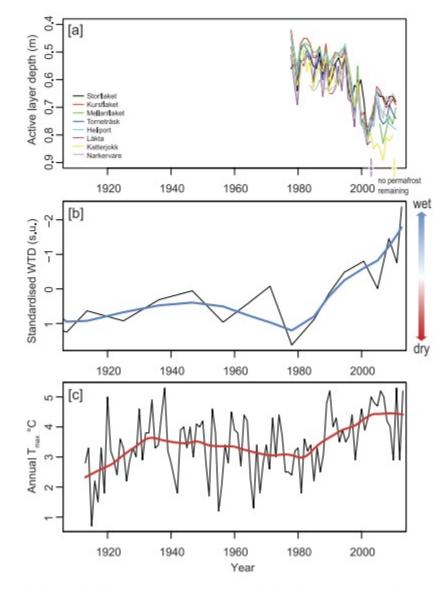





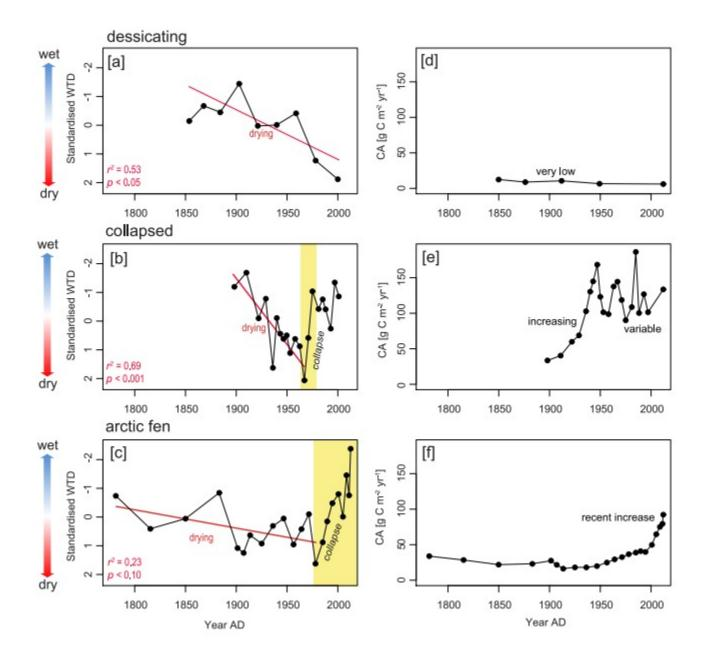
OPEN The long-term fate of permafrost peatlands under rapid climate warming

Received: 04 August 2015 Accepted: 09 November 2015 Published: 09 December 2015 Graeme T. Swindles¹, Paul J. Morris¹, Donal Mullan², Elizabeth J. Watson¹, T. Edward Turner¹, Thomas P. Roland³, Matthew J. Amesbury³, Ulla Kokfelt⁴, Kristian Schoning⁵, Steve Pratte⁶, Angela Gallego-Sala³, Dan J. Charman³, Nicole Sanderson³, Michelle Garneau⁶, Jonathan L. Carrivick¹, Clare Woulds¹, Joseph Holden¹, Lauren Parry⁷ & Jennifer M. Galloway⁸


Permafrost peatlands contain globally important amounts of soil organic carbon, owing to cold conditions which suppress anaerobic decomposition. However, climate warming and permafrost thaw threaten the stability of this carbon store. The ultimate fate of permafrost peatlands and their carbon stores is unclear because of complex feedbacks between peat accumulation, hydrology and vegetation. Field monitoring campaigns only span the last few decades and therefore provide an incomplete picture of permafrost peatland response to recent rapid warming. Here we use a high-resolution palaeoecological approach to understand the longer-term response of peatlands in contrasting states of permafrost degradation to recent rapid warming. At all sites we identify a drying trend until the late-twentieth century; however, two sites subsequently experienced a rapid shift to wetter conditions as permafrost thawed in response to climatic warming, culminating in collapse of the peat domes. Commonalities between study sites lead us to propose a five-phase model for permafrost peatland response to climatic warming. This model suggests a shared ecohydrological trajectory towards a common end point: inundated Arctic fen. Although carbon accumulation is rapid in such sites, saturated soil conditions are likely to cause elevated methane emissions that have implications for climatefeedback mechanisms.



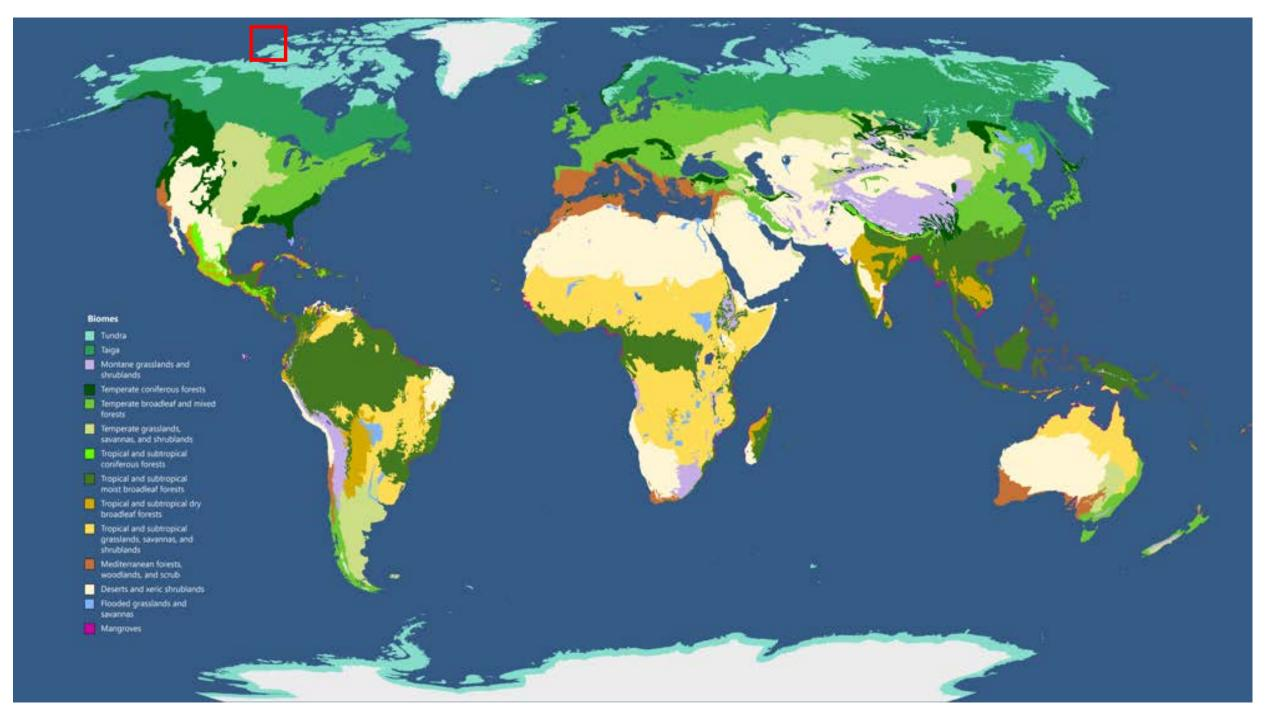




phase	1 intact	2 desiccating	3 threshold	4 collapse	5 arctic fen
study sites (coring locations in yellow)	no modern analogue at study site	1			
carbon accumulation				?	
conceptual model	P PET D PERMAPROSE	B IF ♠ ET		IP ♠ ET column	E IP ♠ ET
system state		•	•		•



Case Study 2: Canadian High Arctic





Geophysical Research Letters

RESEARCH LETTER

10.1029/2019GL082611

Key Points:

- The scological, hydrological, and C accumulation responses of Arctic wetlands to-climate warming may be strongly influenced by wetland type
- Contrasting site specific responses to an increase in growing degree days include increased assess diversity and a shift to shouls dominated.
- Intensive grazing from Arctic genemay be an important driver for recent vegetation change in High Arctic coastal wetlands

Supporting Information:

- Supporting Information 53
- Data Set St

Correspondence to: T. G. Sim, gyl2tgspleeds.ac.uk

Citation:

Sim, T. G., Swindler, G. T., Morris, P. J., Galka, M., Mullan, D., & Galloway, J. M. (2019). Pathways for ecological change in Canadian High Aertic wellands under rapid twentieth century warming. Geophysical Research Letters, 40, 4726–4707. https://doi.org/10.1029/ 2019/GL00261

Received 5 MAR 2019 Accepted 5 APR 2019 Accepted article ordine 11 APR 2019 Published online 15 MAY 2019

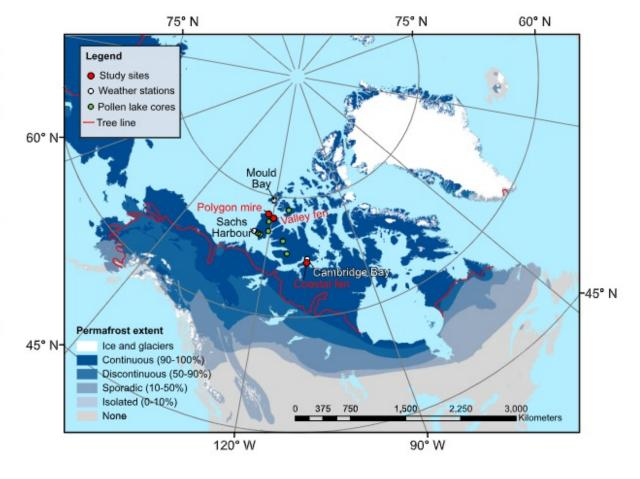
Pathways for Ecological Change in Canadian High Arctic Wetlands Under Rapid Twentieth Century Warming

T. G. Sim 1 10, G. T. Swindles 1.2 10, P. J. Morris 1 10, M. Galka 1, D. Mullan 4, and J. M. Galloway 5.6 10

*School of Geography, University of Leeds, Leeds, UK, *Ottawa-Carleton Geoscience Centre and Department of Earth Sciences, Carleton University, Ottawa, Ontario, Canada, *Department of Geobotany and Plant Ecology, Faculty of Biology and Environmental Protection, University of Eddl, Eddl, Poland, *School of Natural and Built Environment, Queen's University Belfant, Belfant, UK, *Aarhus Institute of Advanced Studies (AIAS), Aarhus University, Aarhus, Denmark, *Natural Resources Canada/Resources naturelles Canada, Geological Survey of Canada/Commission giologique du Canada, Calgary, Alberta, Canada

Abstract We use paleoecological techniques to investigate how Canadian High Arctic wetlands responded to a mid-twentieth century increase in growing degree days. We observe an increase in wetness, moss diversity, and carbon accumulation in a polygon mire trough, likely related to ice wedge thaw. Contrastingly, the raised center of the polygon mire showed no clear response. Wet and dry indicator testate amoebae increased concomitantly in a valley fen, possibly relating to greater inundation from snowmelt followed by increasing evapotranspiration. This occurred alongside the appearance of generalist hummock mosses. A coastal fen underwent a shift from sedge to shrub dominance. The valley and coastal fens transitioned from minerogenic to organic-rich wetlands prior to the growing degree days increase. A subsequent shift to moss dominance in the coastal fen may relate to intensive grazing from Arctic goese. Our findings highlight the complex response of Arctic wetlands to warming and have implications for understanding their future carbon sink potential.

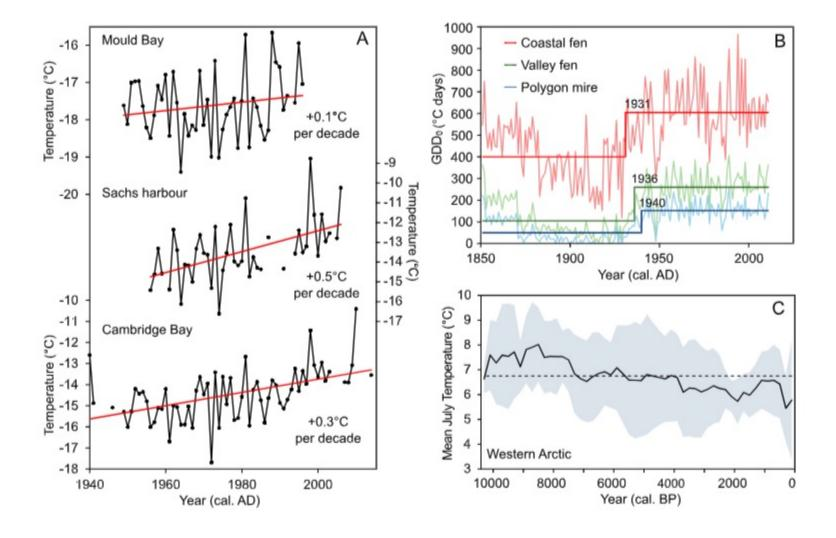
Plain Language Summary The response of Arctic wetland ecosystems and carbon stores to climate change is uncertain. We investigate the response of wetland ecosystems in the Canadian High Arctic to twentieth century climate warming. We use proxies for changes in vegetation (plant macrofossils) and wetness (testate amoebae) preserved in the wetland soil in combination with radiocarbon dating to reconstruct the past ecology of these wetlands. This approach allows us to explore beyond the timeframe of monitoring studies. Our results suggest that wetland type is an important determinant of the response of ecological, hydrological, and soil carbon accumulation to climate warming. Our findings highlight the clear but complex response of Arctic wetlands to twentieth century warming. This has important implications for understanding the future carbon sink potential of these ecosystems.

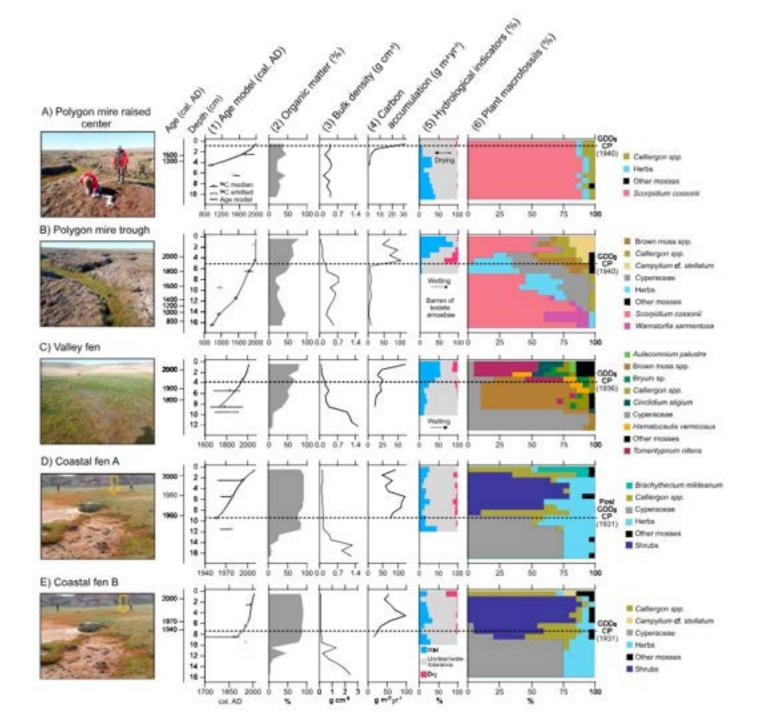












Key findings – one size doesn't fit all!

- Warming of the western Canadian Arctic has caused a mid-twentieth century increase in growing degree days above 0 °C (GDD₀)
- We observe an increase in wetness, moss diversity, and carbon accumulation in a polygon mire trough, likely related to ice wedge thaw.
- The coastal fen underwent a shift from sedge to shrub dominance.
- The valley and coastal fens transitioned from minerogenic to organic-rich wetlands (~peatlands) prior to the growing degree days increase.
- Our findings highlight the complex response of Arctic wetlands to warming and have implications for understanding their future carbon sink potential

Nightmare scenarios of permafrost thaw

- The carbon bomb
- The pollution bomb
- Unknown viruses/bacteria being released!









OPEN Permafrost dynamics and the risk of anthrax transmission: a modelling study

Elisa Stella¹, Lorenzo Mari², Jacopo Gabrieli³, Carlo Barbante^{1,3} & Enrico Bertuzzo^{1,3}

A recent outbreak of anthrax disease, severely affecting reindeer herds in Siberia, has been reportedly associated to the presence of infected carcasses or spores released from the active layer over permafrost, which is thawing and thickening at increasing rates, thus underlying the re-emerging nature of this pathogen in the Arctic region because of warming temperatures. Anthrax is a global zoonotic and epizootic disease, with a high case-fatality ratio in infected animals. Its transmission is mediated by environmental contamination through highly resistant spores which can persist in the soil for several decades. Here we develop and analyze a new epidemiological model for anthrax transmission that is specifically tailored to the Arctic environmental conditions. The model describes transmission dynamics including also herding practices (e.g. seasonal grazing) and the role of the active layer over permafrost acting as a long-term storage of spores that could be viable for disease transmission during thawing periods. Model dynamics are investigated through linear stability analysis, Floquet theory for periodically forced systems, and a series of simulations with realistic forcings. Results show how the temporal variability of grazing and active layer thawing may influence the dynamics of anthrax disease and, specifically, favor sustained pathogen transmission. Particularly warm years, favoring deep active layers, are shown to be associated with an increase risk of anthrax outbreaks, and may also foster infections in the following years. Our results enable preliminary insights into measures (e.g. changes in herding practice) that may be adopted to decrease the risk of infection and lay the basis to possibly establish optimal procedures for preventing transmission; furthermore, they elicit the need of further investigations and observation campaigns focused on anthrax dynamics in the Arctic environment.



Anthrax kills one, infects 21 others as melting permafrost causes outbreak in Russia's far north

Proceed flow J. Burg 2010 at 8 Years, speciment flow J. Burg 2016 at 8 Stars






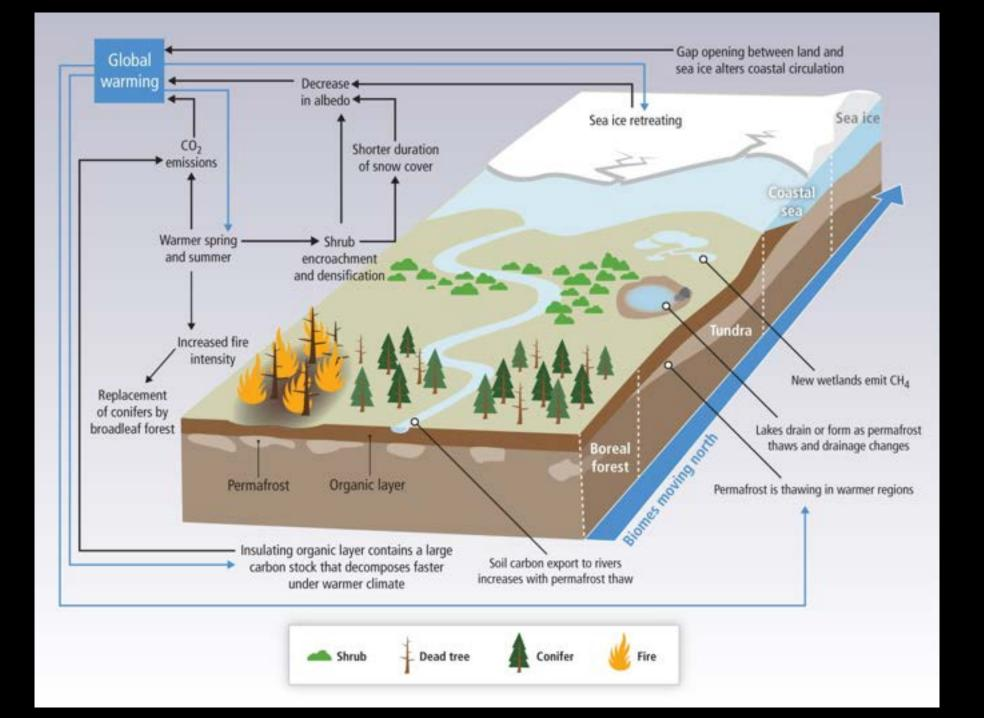
Scientists Fear Cataclysmic 'Factor X' Will Emerge From Earth's Permafrost

Story by Pandora Dewan + 1d

There could be something big lurking in the Earth's permafrost.

As the planet continues to warm, scientists fear a host of deadly diseases will be unleashed from the frozen earth. after lying dormant for decades, centuries, and even millennia. The war between Russia and Ukraine has crippled our attempts to prepare ourselves, and the expansion of mining in the polar regions could nudge us even closer to opening this Pandora's Box.







The ongoing success of QUB Geography!

The world is in crisis. Be part of the solutions. Study Geography at Queen's



Be part of our geographical family. Follow us on social media. Please tell us what we can do to support you!

Contact me anytime (Head of Geography): g.swindles@qub.ac.uk

National Student Survey (NSS):

- Geography (non-specific):
- 2nd in the UK for teaching on my course
- 2nd in the UK for learning opportunities
- 5th in the UK for organisation and management
- 5th in the UK for student voice

10 Queen's subjects in the top 200 in the world (ARWU, 2022):

• Geography 151 – 200 (out of 300)

New MSc in Climate Change